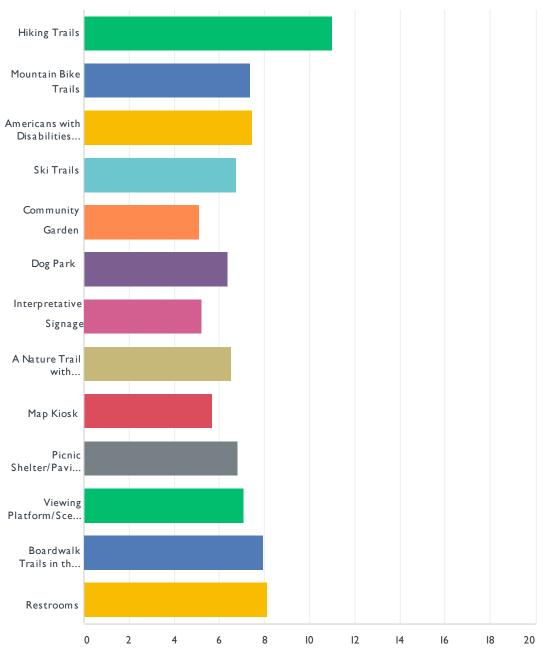
Q1 Please rate the level of priority your local community should place on investing in each of the following facilities at the Settlers Bay Coastal Park over the next five years:

Answered: 83 Skipped: 0

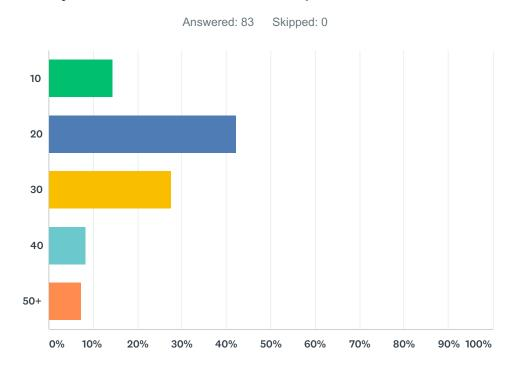




#### Settlers Bay Coastal Park

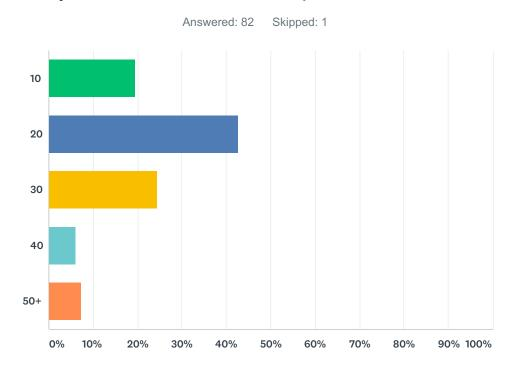
	1	2	3	4	5	6	7	8	9	10	11	12	13	TOTAL	SCORE
Hiking Trails	52.70%	17.57%	5.41%	2.70%	1.35%	5.41%	4.05%	1.35%	0.00%	2.70%	4.05%	1.35%	1.35%		
	39	13	4	2	1	4	3	1	0	2	3	1	1	74	11.01
Mountain Bike Trails	5.26%	17.11%	11.84%	10.53%	3.95%	2.63%	2.63%	7.89%	6.58%	6.58%	9.21%	3.95%	11.84%		
	4	13	9	8	3	2	2	6	5	5	7	3	9	76	7.38
Americans with Disabilities Act Trails	9.46%	8.11%	8.11%	8.11%	2.70%	9.46%	9.46%	9.46%	12.16%	8.11%	6.76%	8.11%	0.00%		
	7	6	6	6	2	7	7	7	9	6	5	6	0	74	7.43
Ski Trails	2.74%	6.85%	9.59%	9.59%	9.59%	10.96%	2.74%	5.48%	5.48%	10.96%	10.96%	9.59%	5.48%		
	2	5	7	7	7	8	2	4	4	8	8	7	4	73	6.74
Community Garden	1.35%	4.05%	1.35%	4.05%	4.05%	9.46%	10.81%	8.11%	12.16%	6.76%	8.11%	10.81%	18.92%		
	1	3	1	3	3	7	8	6	9	5	6	8	14	74	5.11
Dog Park	9.21%	5.26%	10.53%	6.58%	5.26%	6.58%	6.58%	2.63%	3.95%	2.63%	11.84%	15.79%	13.16%		
	7	4	8	5	4	5	5	2	3	2	9	12	10	76	6.37
Interpretative Signage	0.00%	2.78%	4.17%	2.78%	5.56%	2.78%	15.28%	12.50%	8.33%	12.50%	12.50%	9.72%	11.11%		
	0	2	3	2	4	2	11	9	6	9	9	7	8	72	5.21
A Nature Trail with Interpretative Signage	2.78%	5.56%	5.56%	5.56%	5.56%	12.50%	9.72%	13.89%	9.72%	9.72%	9.72%	6.94%	2.78%		
	2	4	4	4	4	9	7	10	7	7	7	5	2	72	6.54
Map Kiosk	1.33%	4.00%	4.00%	6.67%	6.67%	6.67%	9.33%	6.67%	14.67%	10.67%	10.67%	9.33%	9.33%		
	1	3	3	5	5	5	7	5	11	8	8	7	7	75	5.71
Picnic Shelter/Pavilion	1.33%	2.67%	9.33%	12.00%	10.67%	12.00%	4.00%	9.33%	8.00%	16.00%	5.33%	6.67%	2.67%		
	1	2	7	9	8	9	3	7	6	12	4	5	2	75	6.84
Viewing Platform/Scenic Overlook	1.30%	6.49%	7.79%	3.90%	18.18%	14.29%	3.90%	10.39%	10.39%	7.79%	6.49%	7.79%	1.30%		
	1	5	6	3	14	11	3	8	8	6	5	6	1	77	7.06
Boardwalk Trails in the Salt Marsh/Viewing Area for Ocean	7.89%	5.26%	10.53%	19.74%	11.84%	3.95%	10.53%	7.89%	2.63%	5.26%	1.32%	5.26%	7.89%	70	7.05
	6	4	8	15	9	3	8	6	2 500/	4	1	4	6	76	7.95
Restrooms	8.97%	16.67%	10.26%	7.69%	12.82%	5.13%	11.54%	3.85%	2.56%	2.56%	1.28%	1.28%	15.38%	70	0.40
	7	13	8	6	10	4	9	3	2	2	1	1	12	78	8.12

# Q2 How many cars should be able to park at the west entrance?



ANSWER CHOICES	RESPONSES	
10	14.46%	12
20	42.17%	35
30	27.71%	23
40	8.43%	7
50+	7.23%	6
TOTAL		83

# Q3 How many cars should be able to park at the north entrance?



ANSWER CHOICES	RESPONSES	
10	19.51%	16
20	42.68%	35
30	24.39%	20
40	6.10%	5
50+	7.32%	6
TOTAL		82

### **Q4** Additional Comments

Answered: 33 Skipped: 50

#	RESPONSES	DATE
1	I don't have much input on the amount of trails. I would like to suggest that additional speed bumps are added to Settlers Bay access points and signs placed at the beginning of each trailhead that inform the parties, wildlife may be present. I would recommend signs at all public parks.	5/18/2018 9:17 AM
2	Parking should be free, in order to encourage usage. There should be 'Clean after your dog' sign so that they pick up their dog droppings. During Iditarod events there, rent golf club's parking lot, as no one plays golf in the winter.	5/18/2018 8:09 AM
3	This park should not be developed without proper road access that does not require using existing subdivision roads. These roads can barely adequately handle current traffic levels, are narrow, and are often used by families living adjacent to these streets. There are many small children on or near these roads daily. Allowing the use of these roads for park traffic would be negligible and inexcusable by the MatSu borough.	5/17/2018 3:36 PM
4	REGARDING THE FIRST QUESTION, I TREATED A LOW NUMBER AS A HIGH PRIORITY, AND A HIGH NUMBER AS MY LOWEST PRIORITY AND ALTHOUGH I RANKED EACH ITEM, HAD I NOT BEEN FORCED TO DO SO, I WOULD HAVE PUT A 1 FOR ESSENTIAL ITEMS, SUCH AS hiking trails, restrooms, map kiosk, interpretive and wayfinding signage, viewing platform ski trails, are all necessary priorities. NOTE, I PUT A 2 ON INTERPRETIVE SIGNAGE HOPOING IT WOULD INCLUDE WAYFINDING SIGNAGE I DID NOT SEE A LINE ITEM FOR SIGNAGE TO KEEP FOLKS FROM GETTING LOST. THAT IS AN ESSENTIAL PART OF TRAIL DEVELOPMENT I PUT SKI TRAILS DOWN ON THE LIST BECAUSE I THINK THE HIKING TRAILS CAN BE USED FOR SKIING IN THE WINTER, AND THERE IS NO NEED TO MAKE THE WHOLE AREA A CAN OF WORKS NETWORK OF TRAILS. I PUT MOUNTAIN BIKING DOWN ON THE LIST BECAUSE I DON'T THINK THE AREA IS WELL SUITED FOR THAT AND BECAUSE IT CAN CONFLICT WITH WALKING, BIRDWATCHING (I'VE NEARLY BEEN HIT TWICE BY MOUNTAIN BIKES ON THE TALKEETNA TRAILS) GENERALLY, THE FIRST 8 ARE THINGS THAT ARE NEEDED AND SHOULD RECEIVE THE HIGHEST PRIORITY, NUMBERS 9 THRU 13, I DON'T THINK ARE CRITICAL.	5/9/2018 2:25 PM
5	I don't know enough, yet to properly answer the car parking questions.	5/8/2018 8:57 PM
6	Please, please, no motorized vehicles, especially ATVs. They destroy everything!	5/5/2018 11:23 PM
7	Limited access, i.e. walk or ski only, and minimal parking should be prioritized to provide a quality user experience vs a degraded quantity user experience.	5/4/2018 2:11 PM
8	thank you!	5/4/2018 11:58 AM
9	Not sure on the cars question since the more things available, the more parking would be needed.	5/4/2018 8:27 AM
10	We seriously need an off-leash dog park/trails in the Valley! Anchorage has 7 parks/trails.	5/1/2018 9:24 PM
11	Do not allow motorized vehicles on the trails.	4/24/2018 7:14 PM
12	Please do not allow any motorized vehicles.	4/24/2018 7:13 PM
13	Don't even bother unless you have arranged for security to keep the drug addicted from making it their personal drug den. Community frustration is increasing. Creating a new haven for this behavior is tinder for trouble.	4/23/2018 4:49 AM
14	as long as they aren't in my way!!	4/22/2018 8:04 PM
15	No traffic through settlers bay. Too many people speed through the neighborhood already.	4/22/2018 7:56 AM
16	Don't allow ATVs in the Park! Build it so ATVs can't get in. They will totally destroy this park.	4/22/2018 12:36 AM
16		

#### Settlers Bay Coastal Park

18	Security measures to protect park equipment and property would also be a great investment to make at this park. As a resident in Settler's Bay I can say that security should be made a very high priority to preserve the other investments being made for this park. Our neighborhood park with kids play equipment and a pavilion is vandalized often and has become a place for people to use drugs and dispose of their used needles at. Security gates or cameras might be something to make a high priority so that money invested into this park is not wasted	4/21/2018 8:39 PM
19	Provide appropriate barriers to keep four wheelers and snow machines out of the park. Who will provide the enforcement?	4/21/2018 5:28 PM
20	no 4 wheelers or snow machines	4/21/2018 2:16 PM
21	Make it safer. Right now our park is used mainly for junkies to shoot up and toss their needles. We won't take our kids or pets there.	4/21/2018 1:35 PM
22	There will need to be money for clean up and maintenance for future.	4/21/2018 1:30 PM
23	I am hoping against hope that this will go through and be well done! Also would like to open up volunteer maintenance opportunities in our neighborhood for accountability.	4/21/2018 1:06 PM
24	Since over the years some of the existing trails have been used by equestrians. They should be included in this survey and not prohibited from use except where terrain is not suitable for horse traffic (ie to wet/marshy).	4/21/2018 11:48 AM
25	Don't bring in too much more traffic to settlers bay please ????	4/21/2018 10:29 AM
26	I don't see a map so I have no idea where this park is or how it will be accessed. Therefore, I don't know where the north and west entrances are. I very well may want more parking spots available if I knew where it was that cars would be parking.	4/21/2018 9:49 AM
27	Where is the east entrance? Where is the recognition that the Iditarod NHT (allows motorized use) crosses this property? The boro won't maintain what they have, like the park/campground at the Little Su.	4/21/2018 9:03 AM
28	What a blessing!!	4/21/2018 8:07 AM
29	NO ATVs! Include barriers (e.g., narrow entrances, ditches with big boulders) at trailhead and other key points, as well as explicit signage to discourage ATVs. The kids in and around Settlers Bay will tear up the whole park with their ARVs if vehicle access is not restricted. Consider this as a very high priority.	4/21/2018 7:58 AM
30	I'm within walking distance but I do want to share. Park is to be closed at night?	4/21/2018 7:47 AM
31	Trails!	4/21/2018 7:33 AM
32	Think about including trail work to have a trailhead @ the golf course/Albatross restaurant as well. Settlers Bay LLC wants to continue to work to incorporate this w/ the community. Amos Stephens GM/Superintendent phone 355-1897. Amos@settlersbay.com	4/21/2018 7:20 AM